

Coastside County Water Plan Presentation

January 28, 2020



Tentative Districting Timeline

National Demographics Corporation

2

Step	Description
Two Initial Hearings Dec. 10 and 17	Held prior to release of draft maps. Education and to solicit input on the communities in the City.
Hearings on Draft Maps Jan. 14 and 28	Two meetings to discuss and revise the draft maps and to discuss the election sequencing.
Final Hearing and Adoption Feb. 11	Final public hearing; selection of map and election year sequence; Board adoption.
Election Day: November 2020	First by-division elections held.
Adjust Maps: 2021	Map adjusted using 2020 Census data
Election Day: November 2022	First by-division election held in remaining divisions.

Districting Rules and Goals

National Demographics Corporation

3

Federal Laws	Traditional Redistricting Principles
Equal Population	Communities of interest
Federal Voting Rights Act	Compact
No Racial Gerrymandering	Contiguous
	Visible (Natural & man-made) boundaries
	Respect voters' choices /



Planned future growth (2021 consideration)

continuity in office

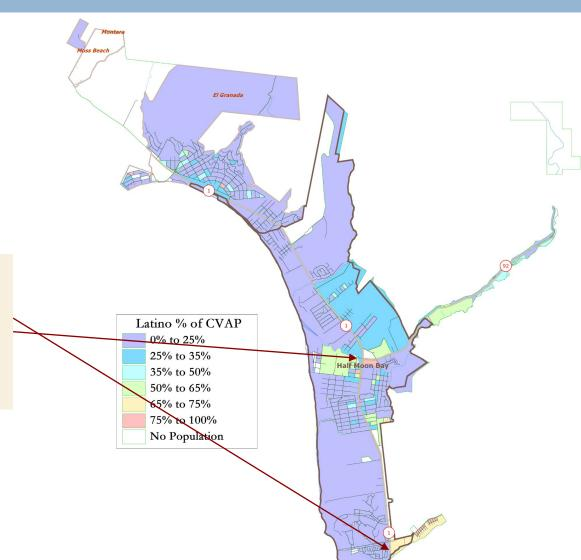
January 28, 2020



National Demographics Corporation

4

Latinos are particularly concentrated around the Hwy 1 / San Mateo Rd (Hwy 92) intersection, and in the south along Miramontes Rd.







January 28, 2020

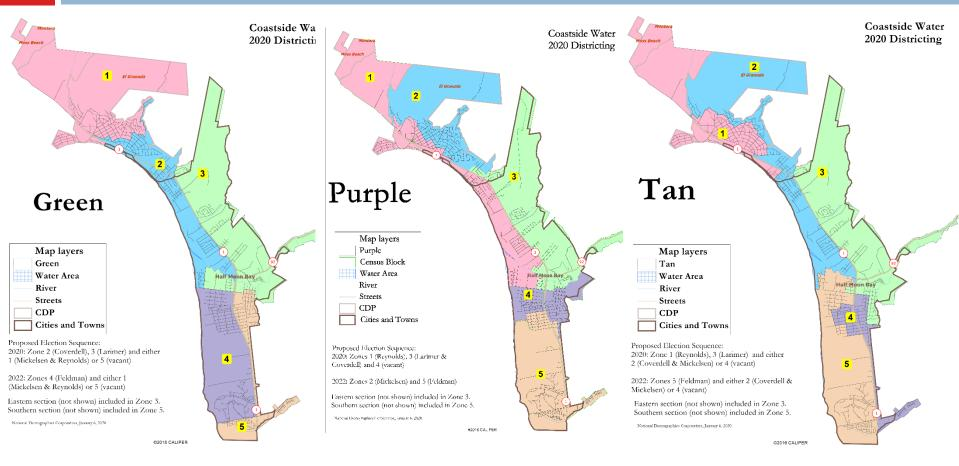
Interactive Review Map

NDC

Original Three

National Demographics Corporation

6

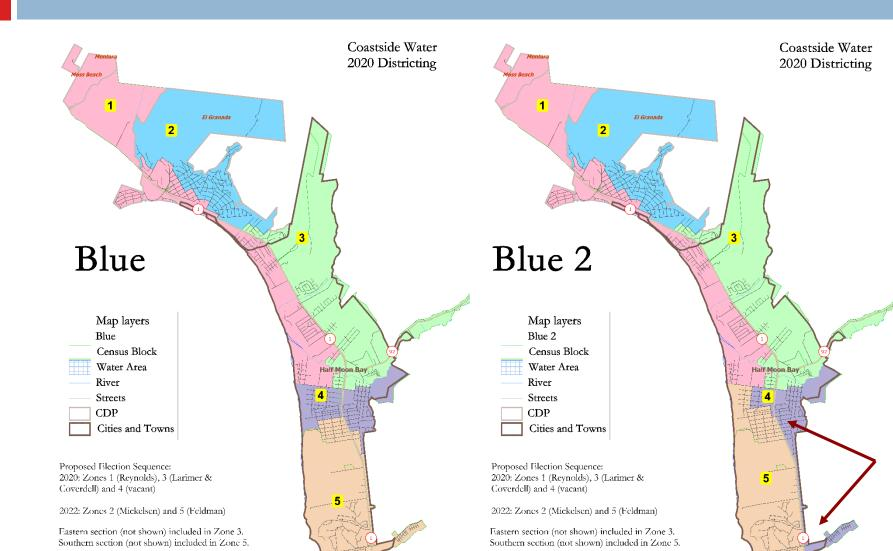


Blue & Blue 2

\$2016 CALIPER

National Demographics Corporation

7



National Demographics Corporation, January 20, 2020.

\$2016 CALIPER

Interactive Review Map

NDC I

Detail Views

National Demographics Corporation

